

Project Status Report 98-08

Upper Mississippi River Long Term Resource Monitoring Program U.S. Geological Survey

An In-situ Sediment Penetrometer for the Characterization of Sediment Type and Bottom Dynamic Conditions

Since impoundment of the Mississippi River in the late 1930's, resource managers have been concerned about a reduction of habitat diversity in backwaters of the Upper Mississippi River System (UMRS) due to sedimentation. As part of a 1989 Habitat Rehabilitation and Enhancement Project, three crescent-shaped islands were constructed in the lower portion of Pool 7 on the Upper Mississippi River (Lake Onalaska) to reduce wind fetch and wave action in the central region of this large, shallow, backwater lake. Personnel from the Environmental Management Technical Center (EMTC) conducted a sediment survey to determine if constructed islands in Lake Onalaska had an effect on sediment distribution, implying that the near-bottom dynamic conditions had been altered by island construction.

Sediment deposition varies according to sediment type (particle size distribution, bulk density, moisture content, and organic content) and bottom dynamic conditions (the prevailing hydrodynamic conditions that lead to sediment erosion, transportation, or accumulation). The measurement of sediment type typically requires extensive sediment sampling with coring devices or Ponar dredges. Determination of bottom dynamic conditions requires continuous recording of flow velocities above the lake bed and sediment resuspension for the period of interest. The logistical demands of such sampling prohibit studies aimed at characterizing large areas for sediment type mapping. However, an in-situ sediment penetrometer (penetrometer), originally developed

Robert F. Gaugush

for use in northern European lakes, can be used to characterize a wide range of sediment types and the prevailing hydrodynamic conditions of an area.

The penetrometer uses the depth of penetration by three weighted rods (L1, L2, and L3) terminating in specifically designed cones to describe the sediment type. The widest and lightest cone, L1, usually penetrates a relatively short distance (1-3 cm) and can provide information on surficial sediments. The heavier and narrower cones, L2 and L3, penetrate further into the sediments and provide more useful information on prevailing bottom conditions. Four zones that can be delineated with penetrometer data are erosion, transport, probable accumulation, and accumulation. Empirical relationships have been developed showing that when values of L2 > 10 cm, then sediment accumulation predominates and the sediments will be characterized by silts and clays with relatively high moisture and organic contents and low bulk density. Values of L2 < 3 cm indicate erosional bottoms dominated by sands and gravel with high bulk density and low moisture and organic content. Zones of sediment transport (areas intermittently accumulating sediments that are later transported away) are indicated when 6 cm < L2 < 10 cm and the ratio of $L_{3}/L_{2} < 1.8$.

Two modifications to the penetrometer were made (Figure 1) at EMTC. First, the rather complex mechanism holding the penetrating rods in place until they

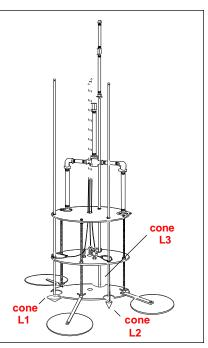


Figure 1. The In-situ sediment penetrometer for characterizing sediment type and bottom dynamic conditions.

were at the sediment-water interface was replaced by using slip joint washers (flexible rubber washers with minimal stretch) connected to a line that ran to the water's surface. Second, the penetrometer was modified for use in relatively shallow waters by attaching a length (2 m) of 0.5" diameter pipe to control its placement on the bottom and help minimize sediment disturbance. This modified penetrometer can still be used for deeper waters by reverting to lowering it with a rope.

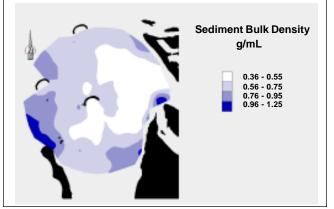


Figure 2. Sediment bulk density pattern around Arrowhead Island.

Penetrometer readings were taken at 100 m intervals along 36 transects (each 1500 m long) radiating outward from Arrowhead Island (Figure 2). Sediment cores were taken at 20 % (randomly chosen) of the penetrometer sites. In order for these penetrometer readings to be useful, the penetration depths must be related to measurable sediment parameters. To develop these relationships, the top ten centimeters of the sediment cores were analyzed for sediment bulk density, moisture content, and organic content. The results of a stepwise, multiple regression of the penetration depths of the three cones and sediment bulk density indicates that 83% of the variance in bulk density can be explained by penetration depths of rods L3 and L1. The inclusion of L2 into the regression does not make a significant contribution to the explanation of the bulk density variance. These results indicate that the penetrometer can "capture" approximately 83% of the changes in sediment bulk density across the sampled area. Sediment bulk density is closely related to sediment moisture content. Most (99%) of the variance in sediment moisture content can be explained by a second-order function of bulk density. In a similar manner, 88% of the variance in sediment organic content can be explained by the bulk density of the sediments.

The sediment distribution around Arrowhead Island shows that the island has established a relatively large "shadow zone" downstream of the island and a smaller "hydraulic cushion" just upstream of the island. These two areas are created as a result of changes in energy resulting from the physical presence of the island. The "shadow" is an area protected from the effects of current and is a low energy zone where fine particulate matter can settle out of suspension. The "hydraulic cushion" results from water building up around the upstream face of the island and deflecting around the island. This smaller area is also a relatively low energy zone where material can settle out of suspension. While Figure 2 only illustrates the pattern in sediment bulk density, the

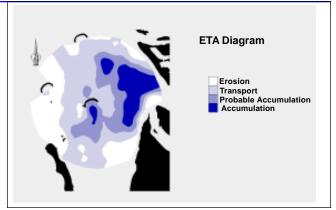


Figure 3. Erosion-Transport-Accumulation (ETA, bottom dynamic conditions) pattern around Arrowhead Island.

distribution of sediment moisture and organic content is very similar. Using penetrometer readings and sediment core data, a map of the bottom dynamic conditions, or an ETA (Erosion-Transport-Accumulation) diagram, for the area around Arrowhead Island was developed (Figure 3). The area behind Arrowhead Island is clearly a zone of accumulation as previously indicated by its low sediment bulk density, high moisture content, and high organic content. Zones of erosion and transport predominate in the area around Arrowhead Island.

The sediment penetrometer represents a means for relatively rapid and accurate characterization of sediment type and type distribution over large off-channel aquatic areas. Sediment characteristics represent a stored "history" of prevalent physical conditions established by the effects of river current and wind generated waves. These physical conditions and sediment characteristics set the stage for much of the distribution and abundance of most of the river's biotic components such as macroinvertebrates, vegetation, and fish. The continued use of the sediment penetrometer in additional studies will allow for cost effective exploration of the relationship between sediment distribution, the energy environment, and biotic responses in the aquatic areas of the Upper Mississippi River System. □

For further information, contact

Dr. Robert F. Gaugush U.S. Geological Survey Environmental Management Technical Center 575 Lester Avenue Onalaska, Wisconsin 54650 Phone: 608/783-7550, ext. 59 E-mail:robert_gaugush @usgs.gov

Project Status Reports (PSRs) are preliminary Long Term Resource Monitoring Program documents whose purpose is to provide information on Program activities. Because PSRs are only subject to internal peer review, they may not be cited. Use of trade names does not imply U.S. Government endorsement of commercial products. All LTRMP Project Status Reports are accessible through the Environmental Management Technical Center's Home Page at http://www.emtc.usgs.gov/

 Andiest 1008
 BULK RATE

 Wited States Department of the Interior
 BULK RATE

 Postage and Fees Paid
 Postage and Fees Paid

 Postage and Fees Paid
 Postage and Fees Paid

 Environmental Management Technical Center
 Distrest Nu safetical Survey

 Formit No. G-790
 SS Lester Avenue

 So Cological Survey
 Postage and Fees Paid

 Postage Survey
 Postage and Fees Paid

 State Action
 Distrest Ni S4650

 So Cological Survey
 States Paid

 So Cological Survey
 Distrest Ni S4650

 So Cological Survey
 Distrest Ni S4650

<